Royal Mines of Zacualpan Mexico 500 Years of Mining History IMPACT SILVER CORP.

Brian V. Hall Behroz Behnam Karen J. Fox

AREAS OF DISCUSSION FOR THIS TALK

- What is the Zacualpan Silver-Gold District
- Historical Significance
- The task at hand for the Data Compilation
- ArcView as a Data Viewer
- ArcView for Data Analysis and Interpretation
- ArcGIS as a Management Tool



WHAT IS THE

ROYAL MINES

OF ZACUALPAN

SILVER - GOLD

DISTRICT?



TYPES OF SILVER – GOLD VEINS ZACUALPAN DISTRICT



Silver-Lead-Zinc Vein



Gold-Silver-Copper Vein



Veins at the Guadalupe Mine

A GOOGLE SEARCH FOR "SILVER, MEXICO"

Taxco Silver Capital of Mexico - Taxco City Guide - Taxco Tourist ...

Taxco is the place to buy **silver** in Mexico. It's also a picturesque colonial town with winding cobblestone streets and white-washed houses. gomexico.about.com/od/colonialcities/p/taxco.htm - 22k

Welcome to ShoreTrips® - TRAVEL TO **TAXCO** – THE **SILVER CAPITAL** OF ...

Acapulco shore excursions and activities by Shoretrips. We test all our Acapulco shore excursions and activities before we list them on our site so we know

...www.shoretrips.com/common/search4.asp?tcode=006254 - 30k -

Silver Jewelry From Taxco Mexico's Silver Capital

Taxco which is pronounced Tahs-ko, itself is located in the hills between Acapulco and Mexico City and is a city with a natural ambiance and charm with its www.articlesbase.com/jewelry-articles/silver-jewelry-from-taxco-mexicos-silver-capital-610465.html - 56k - Cached - Similar pages

Pilot Guides.com: Silver capital of the world: Taxco

Not only has **Taxco** been declared a National Historical Monument, but it's also widely regarded as the **silver capital** of the world. There are 6 working mines ...

www.pilotguides.com/destination_guide/north_america/mexico/taxco_silver.php - 31k -

Taxco, the silver capital of Mexico - a set on Flickr

Flickr is almost certainly the best online photo management and sharing application in the world. Show off your favorite photos and videos to the world, ...

www.flickr.com/photos/myrmardan/sets/72157594397833711/ - 29k - Cached - Similar pages

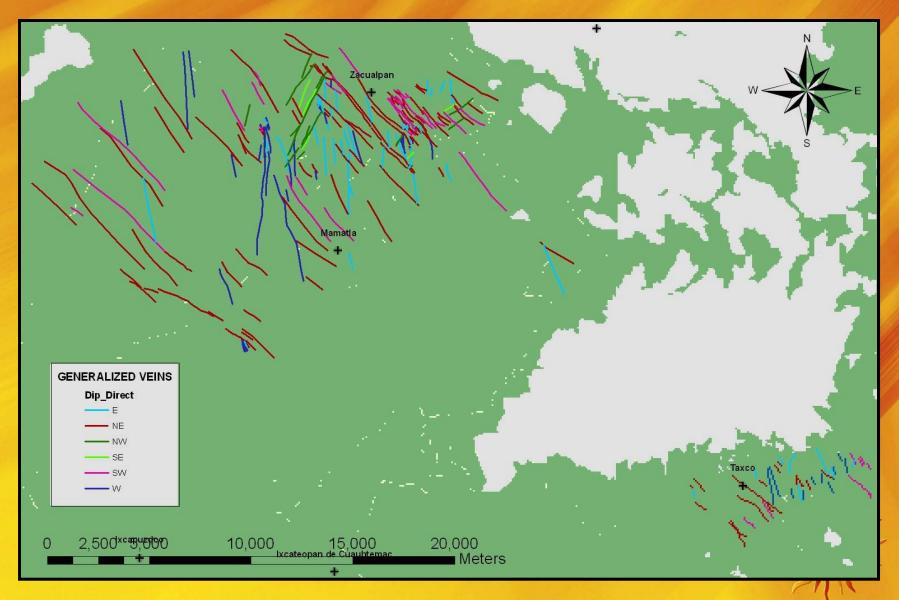
YouTube - The Silver Capital, Tasco, Taxco Mexico

the bigget **silver capital** in the world. ... is just not even trying for a lady on TV! **Taxco** is gorgeous!

LOCATION OF ROYAL MINES OF ZACUALPAN SILVER-GOLD DISTRICT




MAJOR SILVER-GOLD VEINS OF THE ZACUALPAN – TAXCO DISTRICTS



ZACUALPAN'S HISTORICAL SIGNIFICANCE



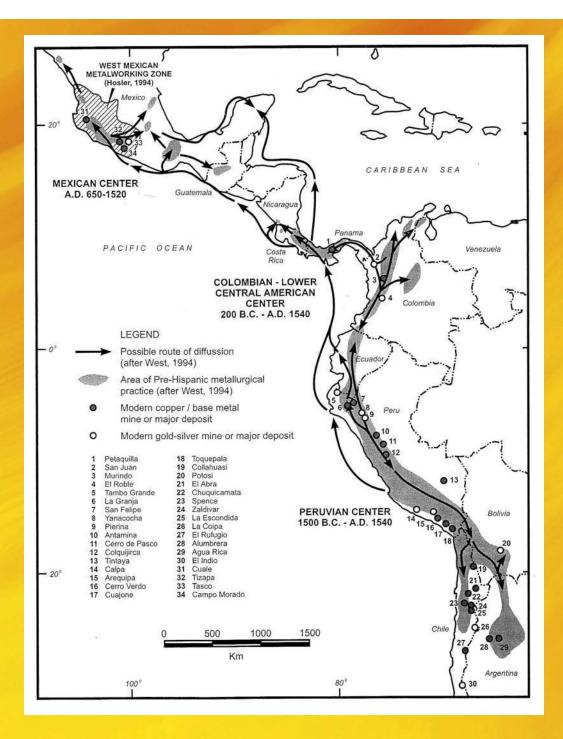
ZACUALPAN - 1890's AND NOW











Pre-Hispanic Mining Centers in Latin America

(From Cathro, R. J., 2000)



OBRAS = OLD MINE WORKINGS















OLD MILLS AND SMELTERS








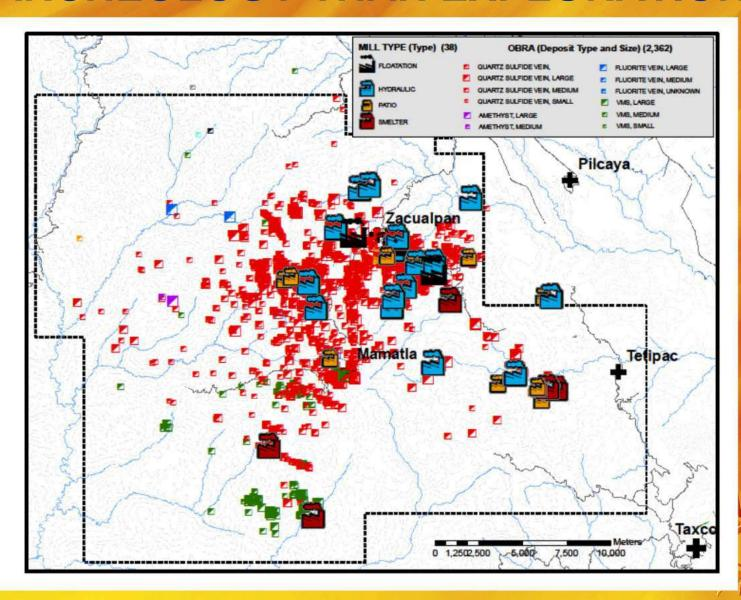








MORE AN EXERCISE IN MINING ARCHEOLOGY THAN EXPLORATION




ZACUALPAN MINEROS (CIRCA 1890's)













THE TASK AT HAND...

THREE SMALL HOUSES FILLED WITH OLD MAPS AND DATA

COMPILE ALMOST 500 YEARS OF MINING ACTIVITY INTO A USABLE DATABASE

FIND MORE MINES SUCH THAT THIS 500 YEAR LEGACY OF MINING CONTINUES



SPREADSHEET STATISTICS

	2006	2007	2008	2009	2010
OLD WORKINGS	132	768	1,031	1,559	2,362
ROCK SAMPLES	4,064	6,730	11,558	15,558	20,877
SOIL SAMPLES	22	2,482	4,343	37,998	45,257
DRILL CORE ASSAY SAMPLES	1,247	3,586	7,516	12,516	23,827
STEAM SEDIMENT SAMPLES	0	0	714	714	1,011
DRILL HOLES	<u>40</u>	<u>97</u>	1,244	2,200	3,725
	5,505	13,663	26,406	70,845	97,059

REPRESENTING 7,376,000 CELLS OF INFORMATION

DATA COMPILATION STATISTICS

CELLS OF INFORMATION IN OTHER SPREADSHEET = 5,324,358

5,000 RECTIFIED MAPS OF WHICH ONLY ABOUT 1,000 HAVE BEEN DIGITIZED INTO SHAPEFILES

8,000 MAPS AWAITING RECTIFICATION

1,500 LAYER FILES WITHIN THE DATA COMPILATION

ALL OF WHICH NEED TO BE ORGANIZED INTO A GEODATABASE




THIS OLD CLAIM MAP IS ABOUT A HUNDRED YEARS OLD

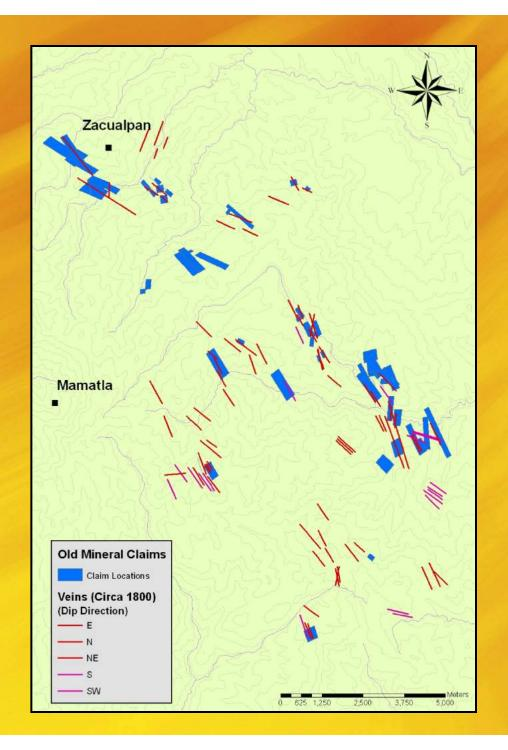




AND THIS OLD MAP IS THOUGHT TO BE ABOUT 200+ YEARS OLD







PREVIOUS

MAP

AFTER

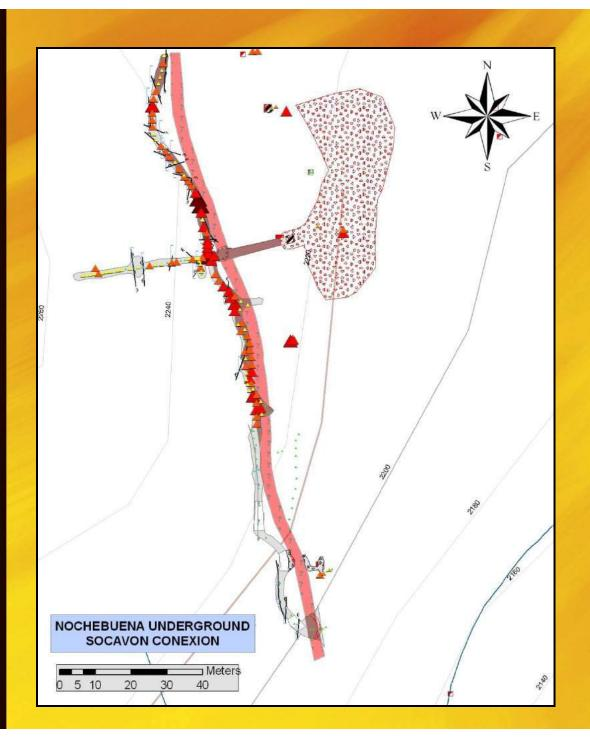
DIGITIZING



ArcVIEW AS A

DATA VIEWER

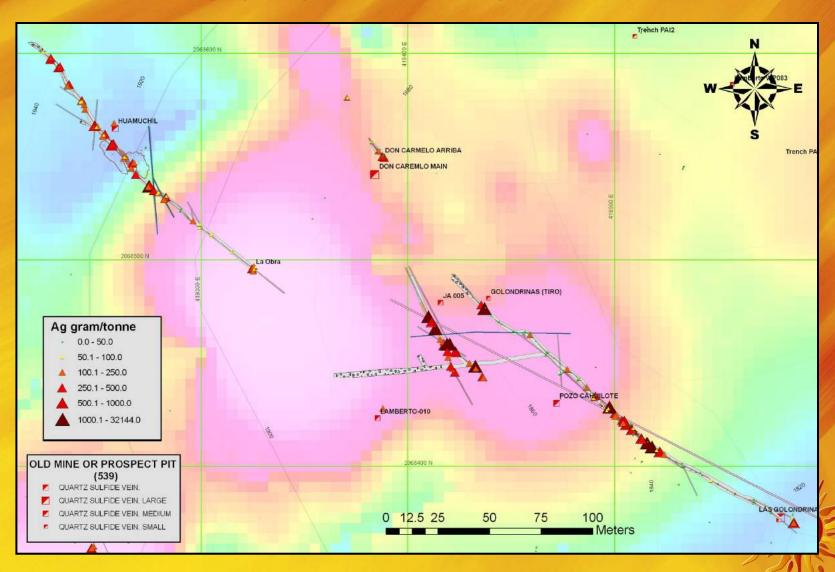




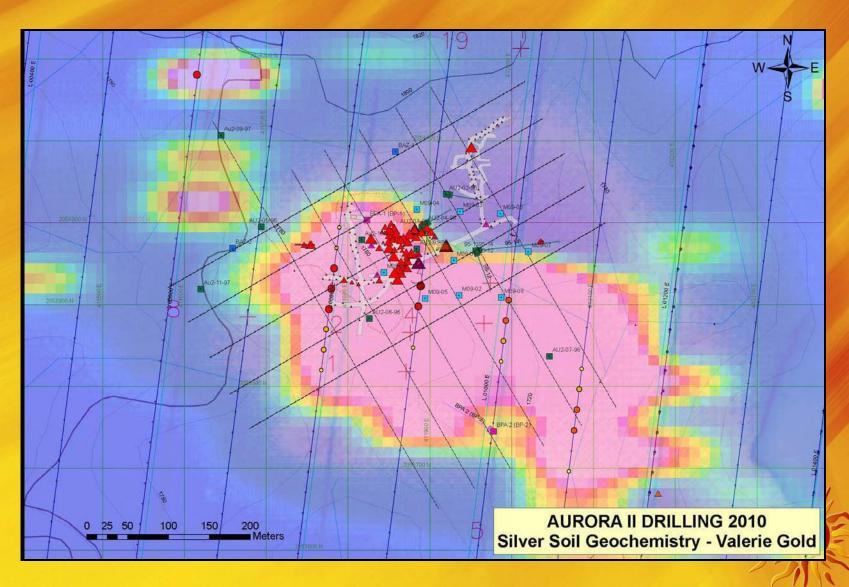
SOCAVON CONEXION DETAILED UNDERGROUND SAMPLING AND **MAPPING**



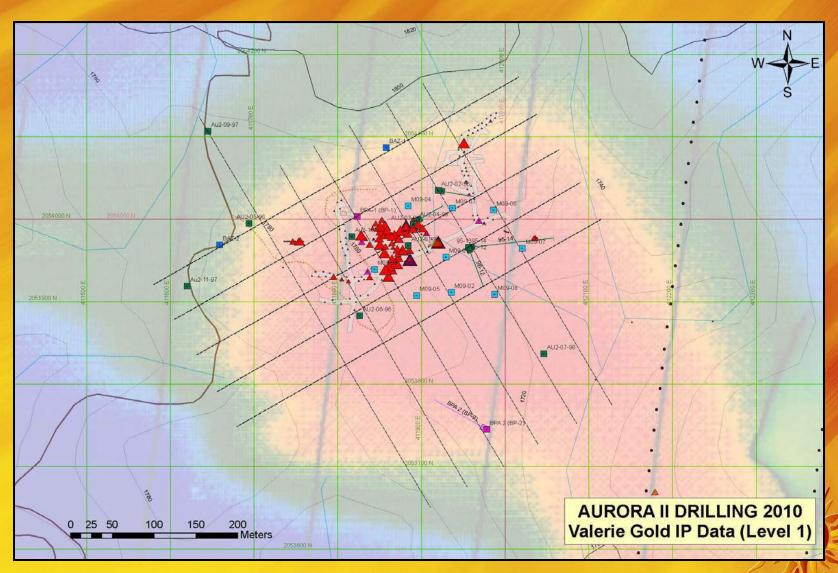
MULTIPLE UNDERGROUND WORKINGS GOLONDRINAS AREA



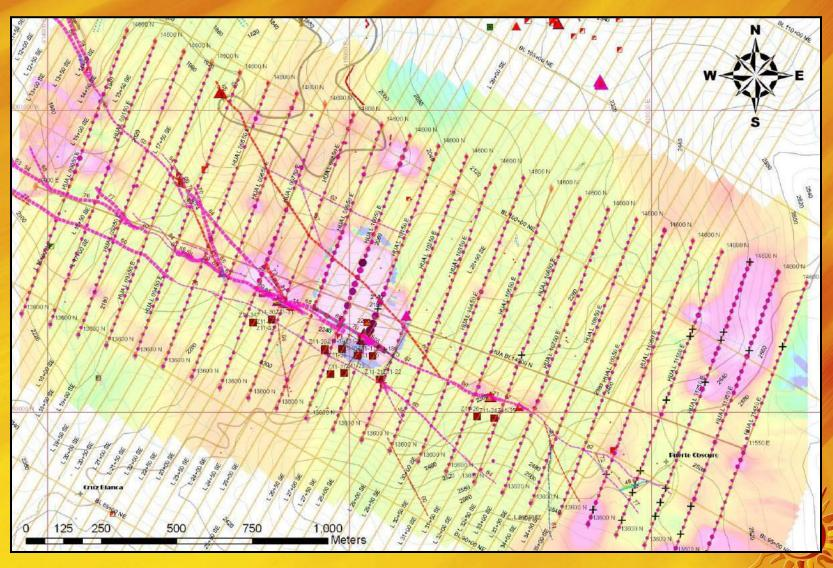
SOIL GEOCHEMISTRY, ROCK SAMPLES AURORA II PROSPECT




INDUCED POLARIZATION, ROCK SAMPLES AURORA II PROSPECT



SOIL GEOCHEMISTRY, VEINS, HUATECOSCO PROSPECT



VEIN THICKNESS IN LONG SECTION HUATECOSCO PROSPECT



ArcVIEW

FOR

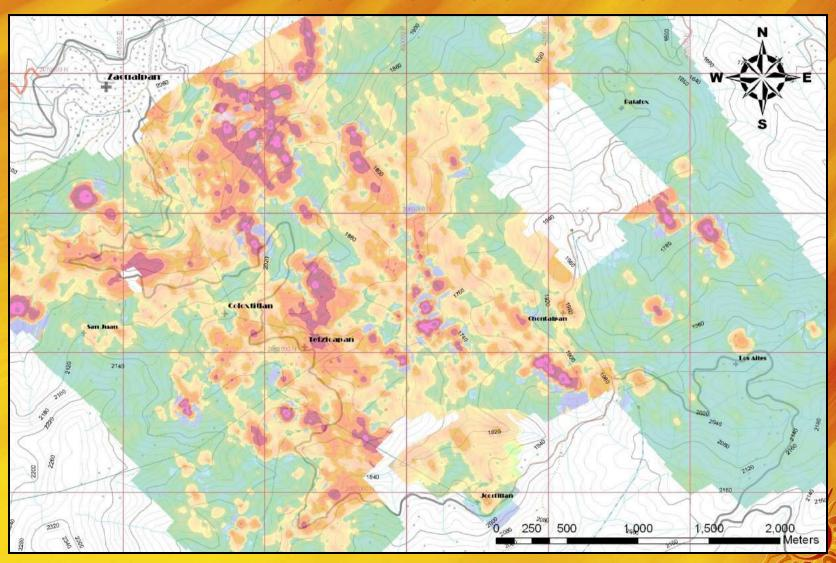
DATA ANALYSIS

AND

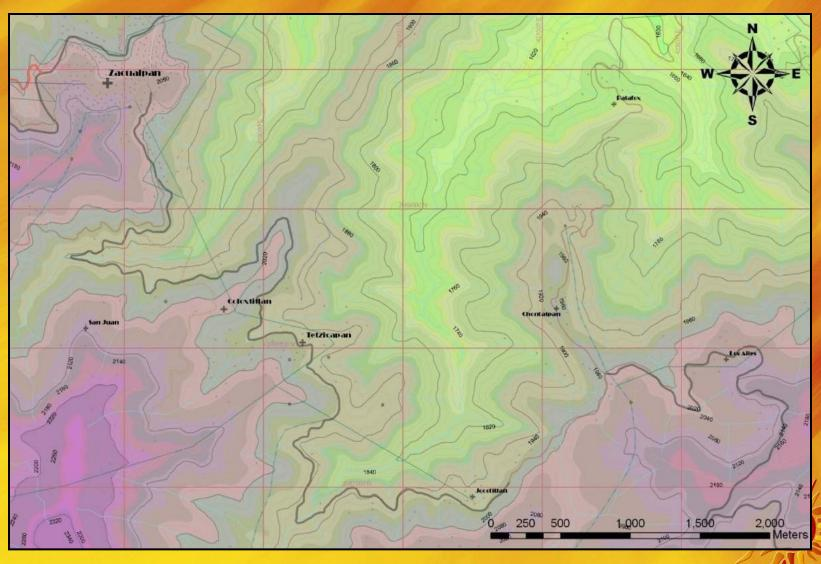
INTERPETATION



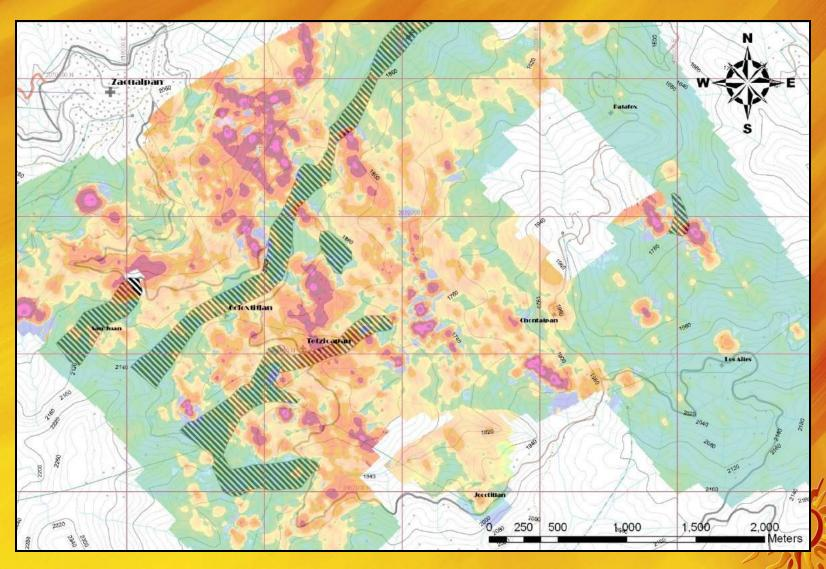
CONTOURED SILVER VALUES LA CADENA SOIL GEOCHEMISTY GRID



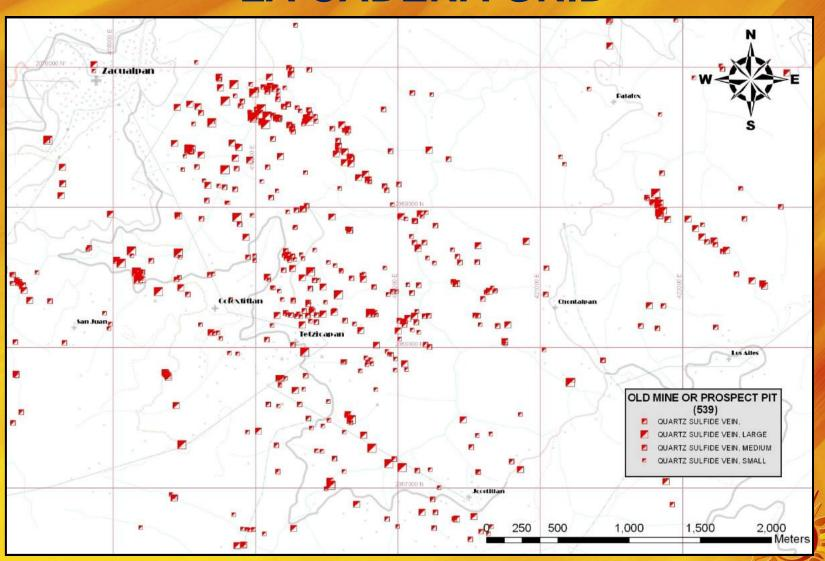
COLOURED ELEVATION DATA LA CADENA SOIL GRID



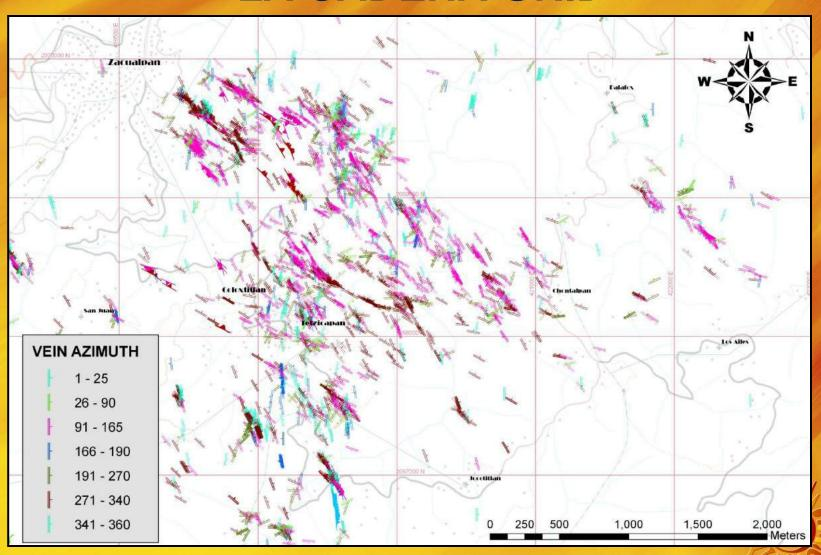
RIDGETOP AREAS SHOWN AND SILVER GEOCHEMISTRY - LA CADENA GRID



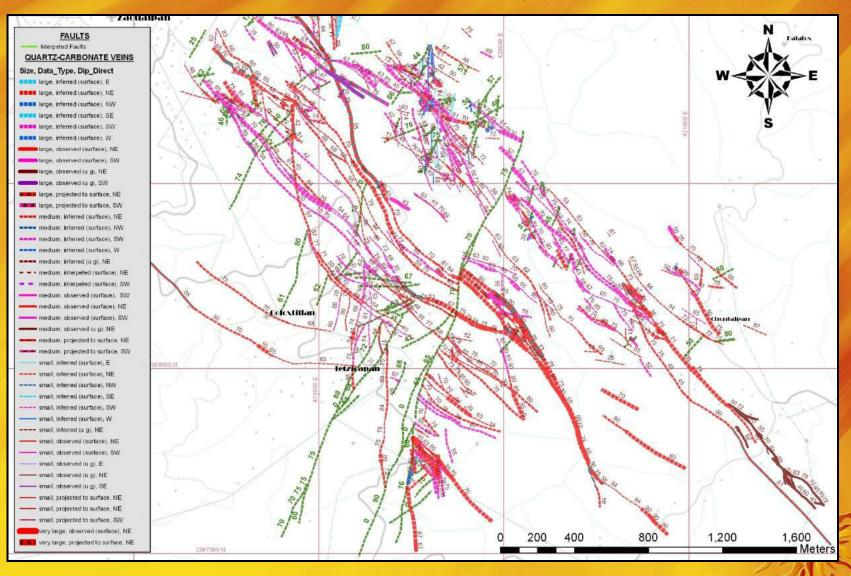
OLD MINE WORKINGS LA CADENA GRID



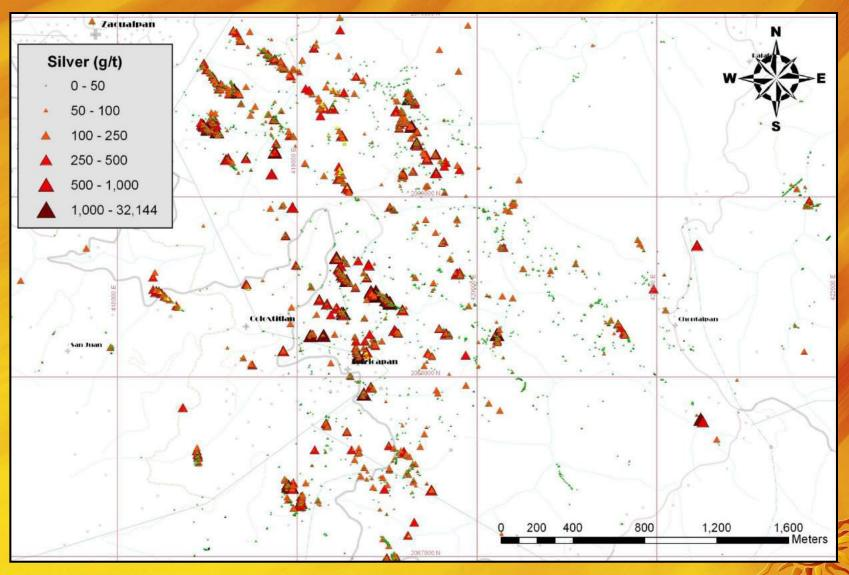
VEIN ORIENTATION MEASUREMENTS LA CADENA GRID



VEIN AND FAULT INTERPETATION LA CADENA GRID



ROCK SAMPLE ASSAYS – SILVER LA CADENA GRID



DRILLING SUCCESS RATE USING ArcVIEW

PREVIOUS SUCESS RATE

31%

DATA BASE DRIVEN SUCCESS RATE
(as of 2009)

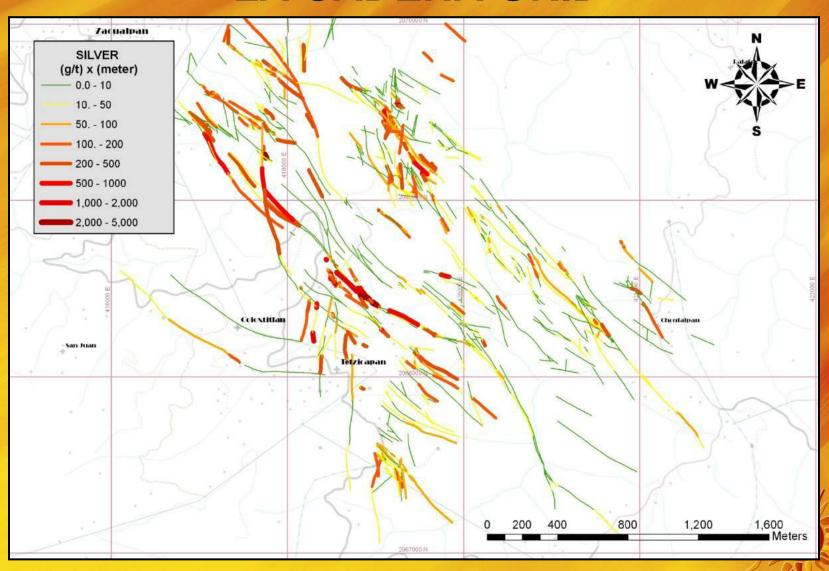
61%

ECONOMIC INTERSECTION DEFINED AS

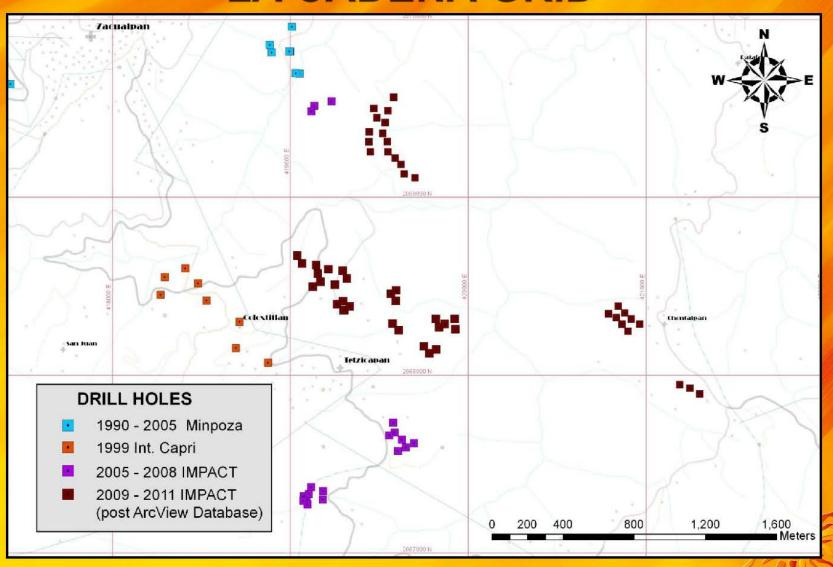
120 g/t Silver across 2.0 meters



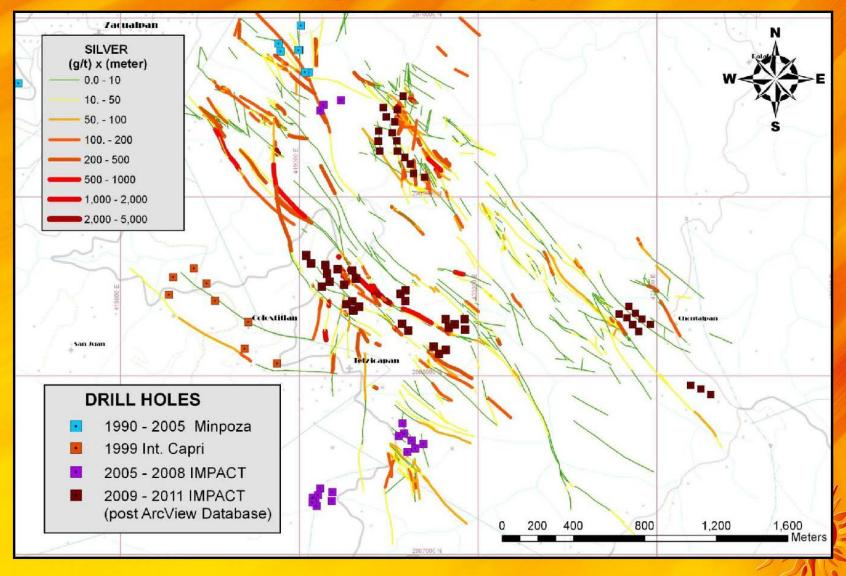
SILVER GRADES TIMES WIDTH FOR VEINS LA CADENA GRID



DRILL HOLES PRE AND POST DATABASE LA CADENA GRID



SILVER VEINS AND DRILL HOLES LA CADENA GRID



DRILL CORE FROM SILVER VEIN LA CADENA GRID



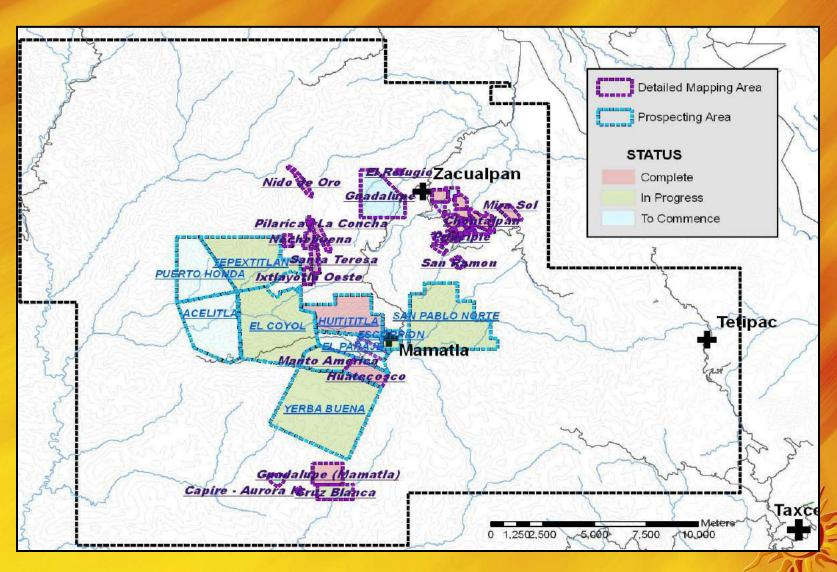
ArcVIEW

ASA

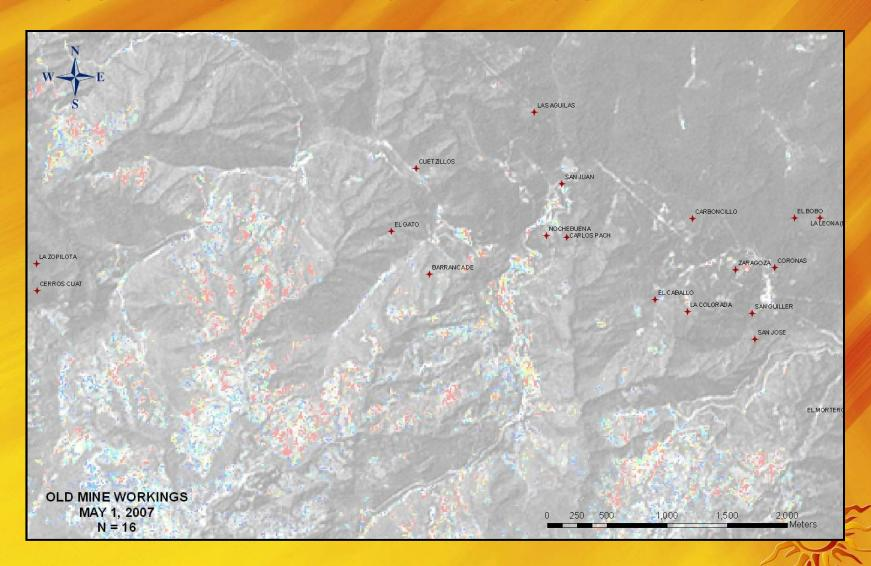
MANAGEMENT TOOL



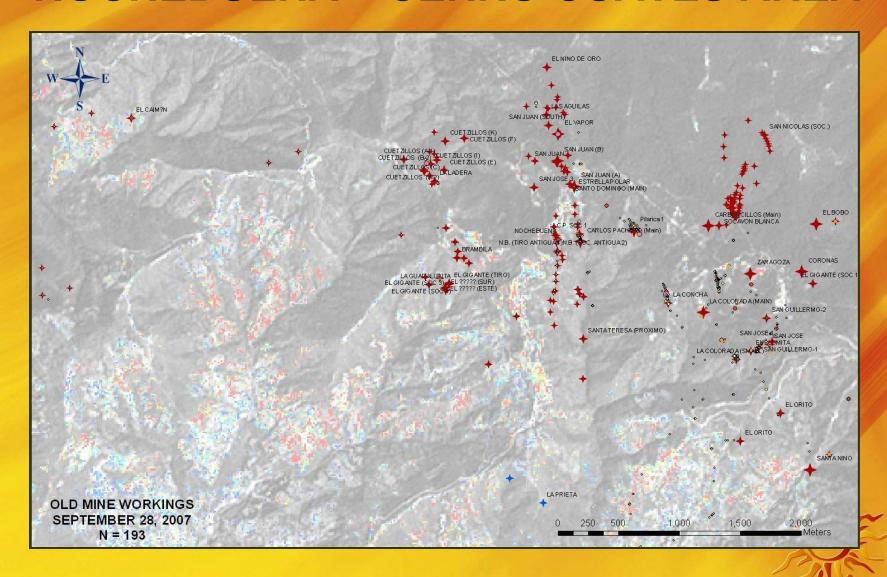
KEEPING ORDER, REPORTING, AND MONITORING PROGESS



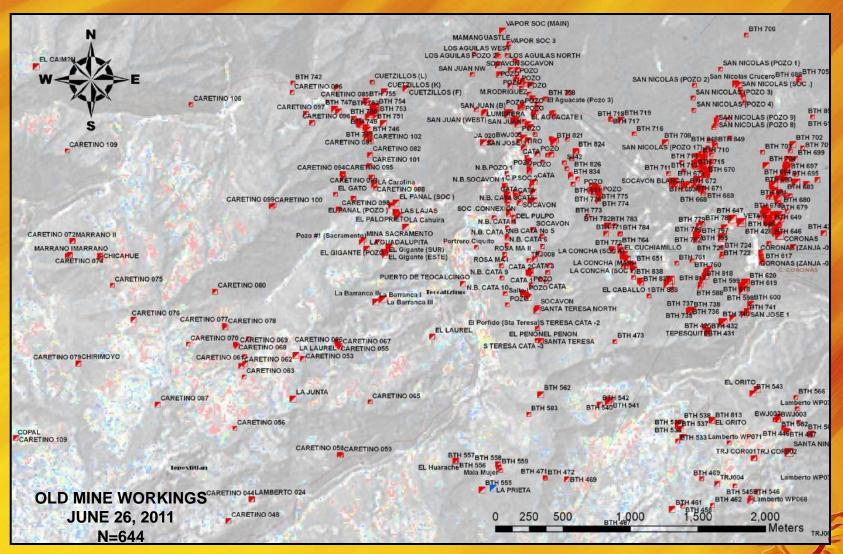
OBRA FINDING OVER TIME NOCHEBUENA – CERRO CUATES AREA



OBRA FINDING (AFTER 5 MONTHS) NOCHEBUENA – CERRO CUATES AREA



OBRA FINDING (AFTER 4 YEARS) NOCHEBUENA – CERRO CUATES AREA



BENEFITS TO DATE

IMPACT HAS BEEN SUCESSFUL IN BRINGING A
NEW MINE INTO PRODUCTION FOR EACH OF THE
PAST FOUR YEARS

ANNUAL SAVINGS RESULTING IN BETTER TARGET SELECTION FOR DRILLING AVERAGE \$2.3 OUT OF A DRILLING BUDGET OF \$5.0

AS FOR THE THREE SMALL HOUSES THAT WERE USED FOR MAP STORAGE, MOST OF THIS DATA NOW RESIDES IN AN EXTERNAL HARD DRIVE

IN TERMS OF SAFETY OUR FIELD CREWS CAN NOW BETTER AVOID CONFLICTED AREAS

THE TASK AT HAND

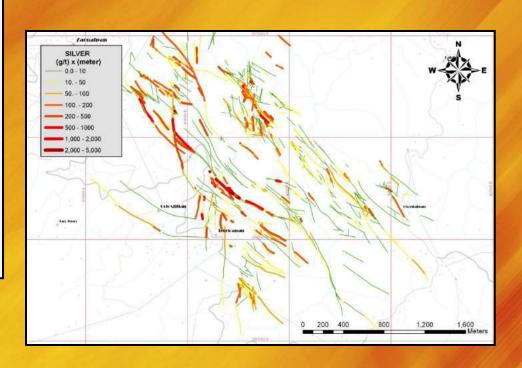
PREVIOUS SUCESS RATE

31%

DATA BASE DRIVEN SUCCESS RATE

61%

Can we improve upon this sucess rate?



By using this sort of approach

PREDICTIVE MODELLING

LOOK AT THE SHAPES OF THE HIGHER-GRADE VEIN SEGMENTS TO DETERMINE COMMON CHARACTERISTICS

CONTINUE TO BUILD AND REFINE THE STRUCTURAL MODEL FOR THE VEIN EVOLUTION

COMPILE AND STUDY THE GEOCHEMICAL TRENDS
WITHIN VEINS, AND VEIN SETS IN ORDER TO
BETTER PREDICT WHERE THE HIGHER GRADE
SILVER AND GOLD ZONES MAY LIE

POSSIBLY MODEL THE DATA USING SPATIAL DATA MODELLER TO DETERMINE THE HIGHEST POTENTIAL AREAS

FUTURE PLANS

COMPLETE THE PROCESS OF DIGITIZING DATA AND MAPS INTO THE DATABASE

CONSTRUCT A GEODATABASE TO BRING ORDER TO OUR DATA

PLACE OUR DATABASE ONTO A SERVER WITH A NETWORK SYSTEM

FOCUS MORE ON DATA INTERPETATION AND ANALYSIS

BEGIN THE PROCESS OF MODELLING OF OUR DATA SUCH IT CAN BE USED IN A PREDICTIVE MANNER.

The End

